Update on NH GRANIT Clearinghouse

Fay Rubin
Earth Systems Research Center
University of New Hampshire
granit.unh.edu

December 4, 2015 Grappone Center, Concord, NH





Presentation Outline



- Overview of GRANIT
- Key GRANIT Data Sets
- Accessing GRANIT Data
- Other GRANIT Resources for the Surveying Community
- Data Updates
- Q&A/Discussion

Overview of GRANIT



- Central GIS Data Clearinghouse at UNH Earth Systems Research Center
- Collaboration of Multiple Data Providers and Data Users
 - State/Federal Agencies
 - Regional Planning Commissions
 - Municipalities
 - Private Sector
 - Non-profit Sector
 - Academic Community
- Core GRANIT Services
 - Create, Archive, and Distribute Data
 - Develop Data Standards
 - Conduct Spatial Analysis
 - Develop and Host Online Resources Map Services, Map Viewers
 - Providing Training and Technical Support
 - Coordinate with Statewide Partners

Current GRANIT Projects



- Core GRANIT Clearinghouse Activities (OEP, NHDOT, NHDES, Fish & Game, DRED)
 - GRANIT Data Hosting/GRANIT Web Site
 - GRANITViewII, NH Wetlands Mapper, NH Wildlife Sitings Site
 - Data Development (Conservation Lands)
- Orthoimagery Project Management (NHDOT)
- Cooperating Technical Partner (FEMA)
 - Floodplain Map Updates Rockingham/Strafford
 - Nonregulatory Products Rockingham/Strafford
 - "Discovery Projects" Coastal Watershed, Connecticut River Watershed
- Impervious Surface Mapping (EPA, PREP)
- Broadband Availability in Coos County (NBRC)
- C-RiSe Climate Risk in the Seacoast (NOAA)
- NH Coastal Viewer Development (NOAA, NHDES)
- "Dirt to Trees to Wildlife" Tool (Town of Randolph, USDA?)

Key GRANIT Data Sets



- Aerial Photography
- Topographic Data
 - Digital Elevation Models (DEMs) LiDAR
 - DEMs- USGS
- Other Imagery
 - USGS Quads (including historic quads)
 - Landsat Data
- Feature Data Layers
 - Base Layers Town Bounds, Road Centerlines, Surface Water
 - Geodetic Control
 - Parcels
 - Floodplains
 - Wetlands
 - Soils
 - Land Use
 - Conservation Lands

Aerial Photography

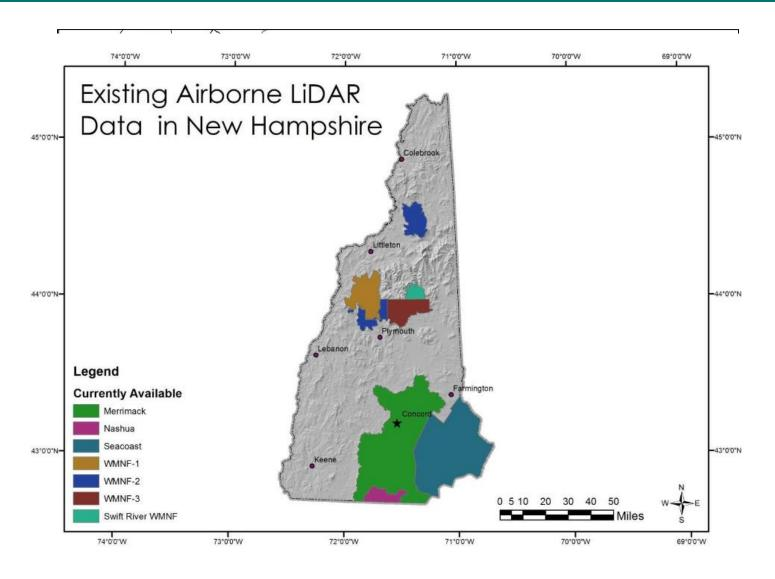




- 1 ft. imagery RGB and CIR:
 - 2010Statewide
 - 2005 SE NH and Lakes Region
- NAIP 1 or 2 meter statewide imagery:
 - 2003, 2004,2006, 2008,2009, 2011,2012, 2014
- Selected Historic Photography

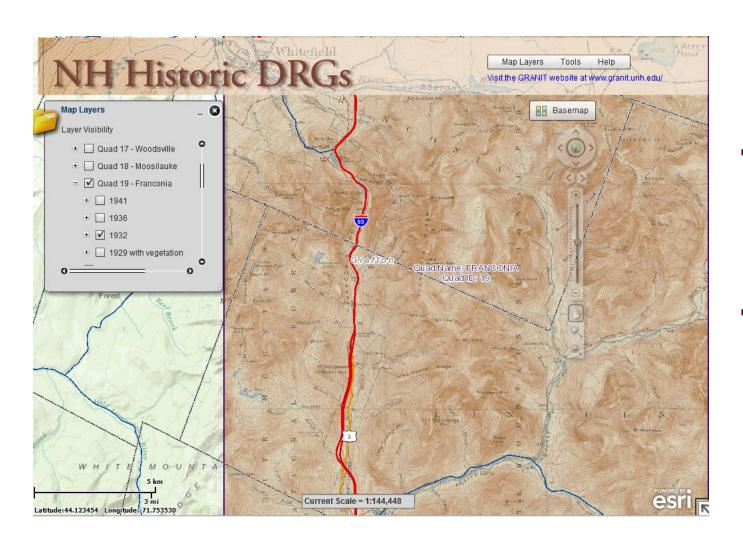
Topographic Data





Other Imagery

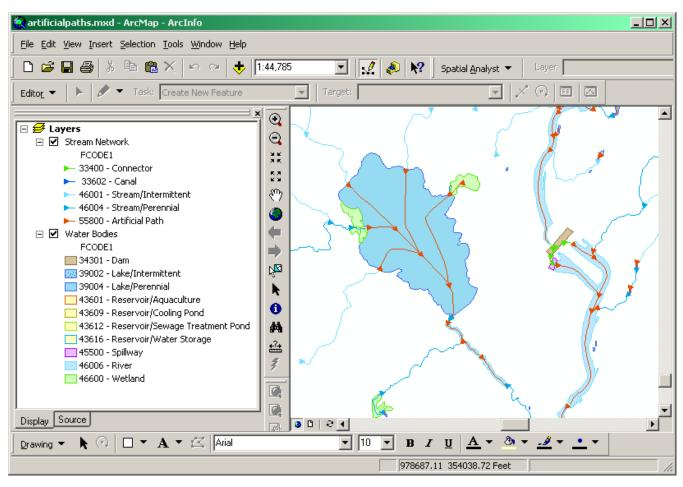




- USGS
 Topographic
 Quads (current and historic)
- Landsat TM Imagery

Base Layers

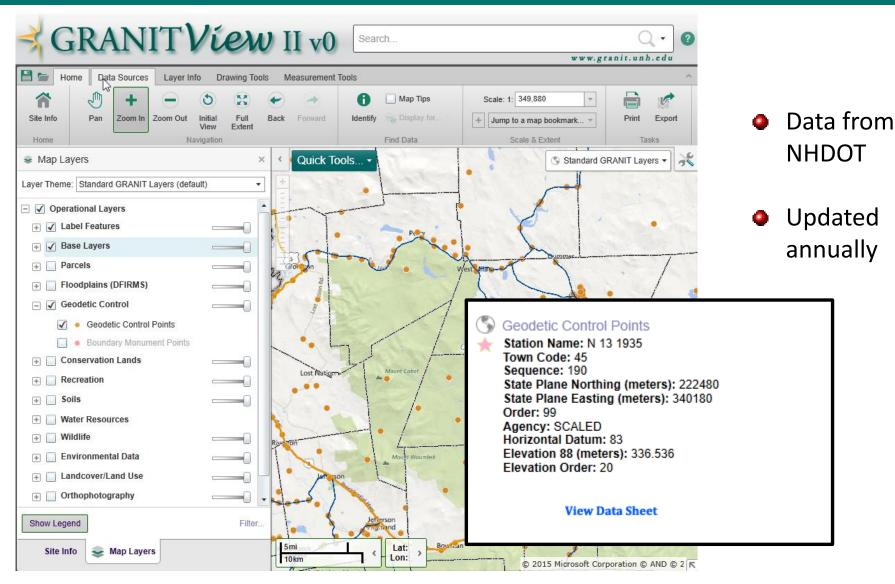




- Political boundaries (town/county)
- Surface water
- Road centerlines
- Railroads
- Pipelines

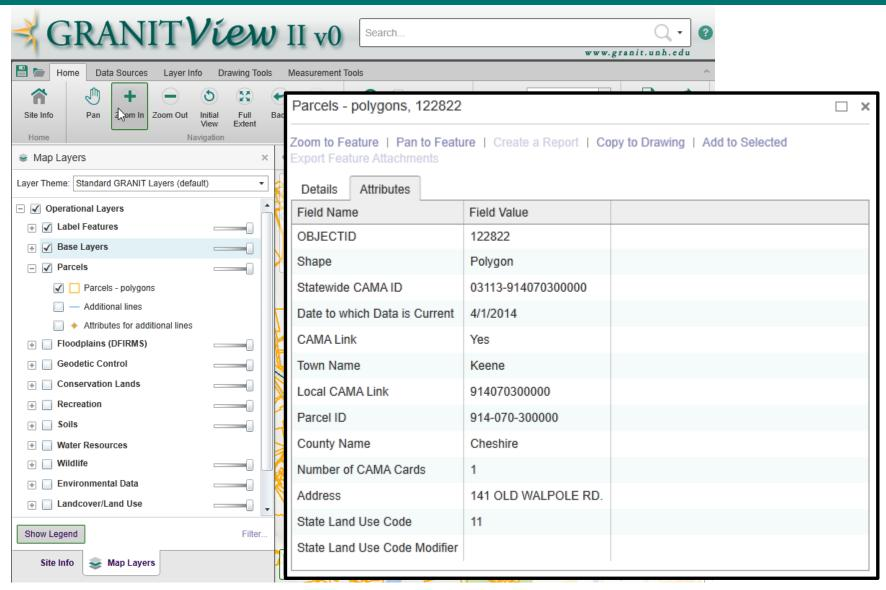
Geodetic Control





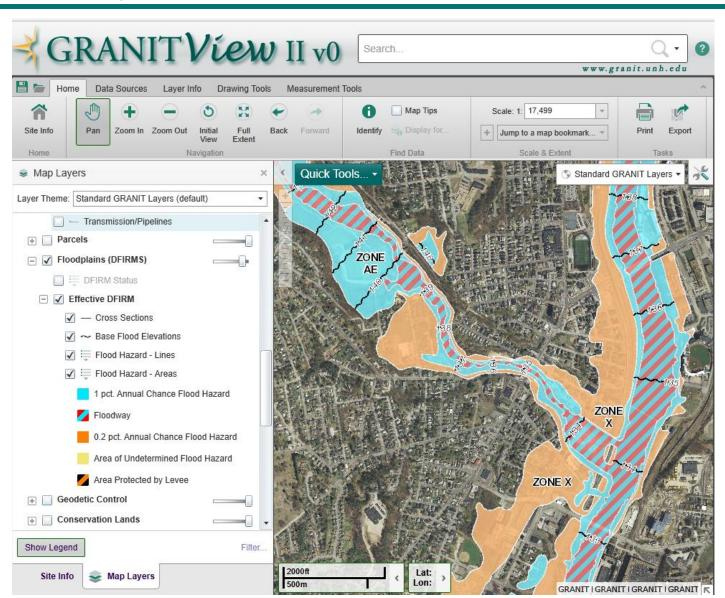
Parcels





Floodplains

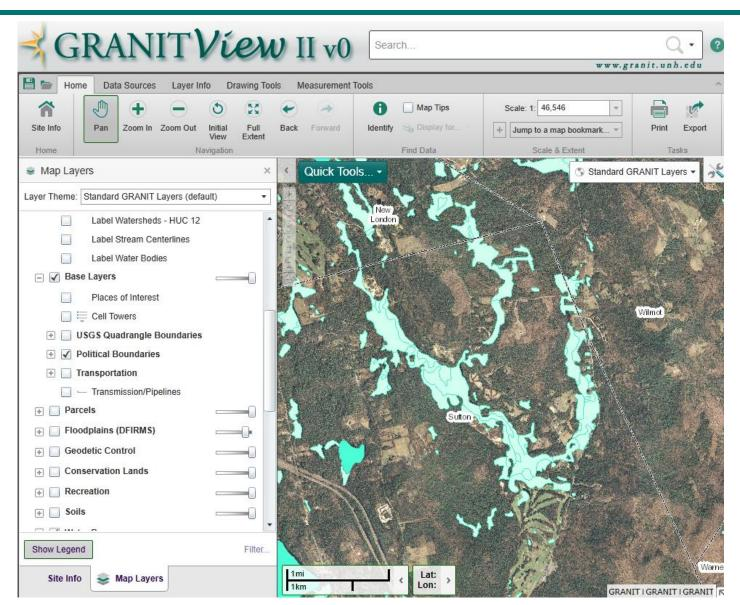




- EffectiveDFIRM datafor all butBelknapCounty
- Includes floodplains, floodways, crosssections, BFE's, etc.

Wetlands

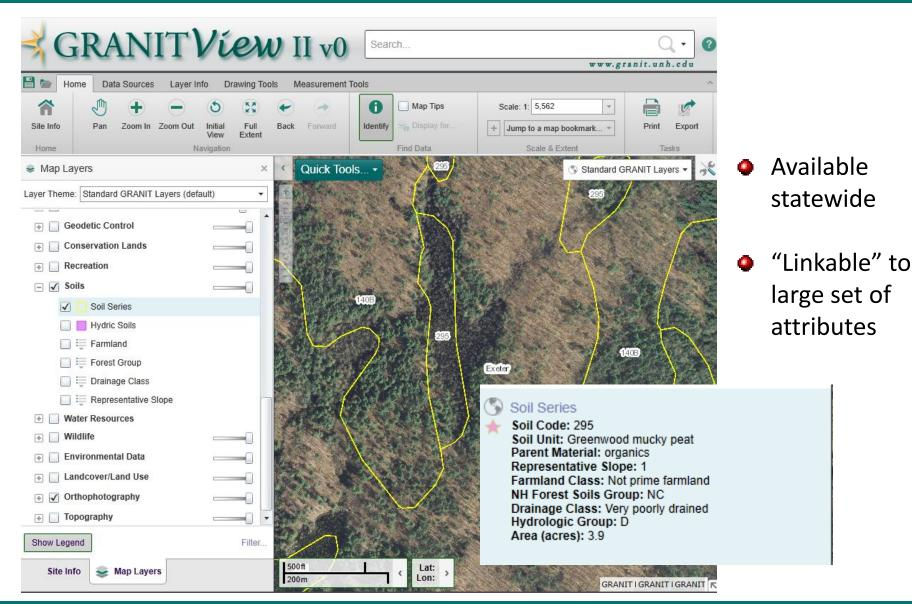




- Available statewide
- Most of state
 from
 interpretation
 of 1970's
 photography;
 2014/2015
 updates in
 seacoast

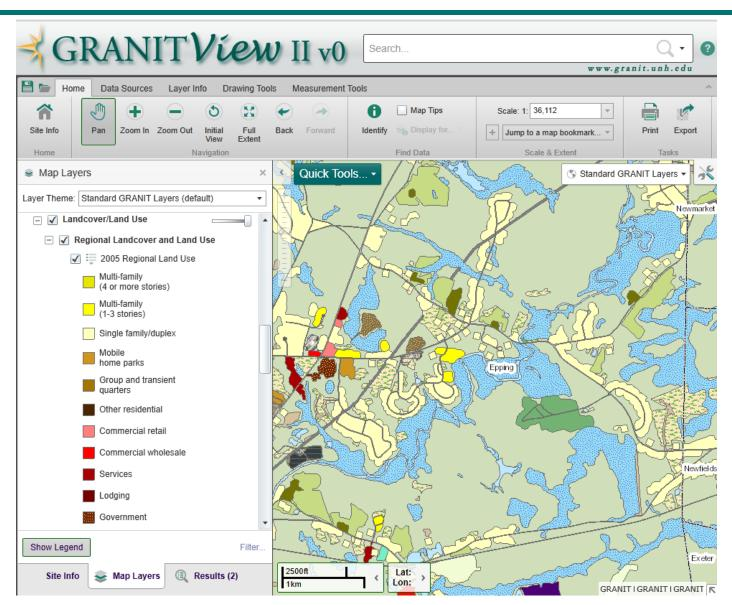
Soils





2010 Land Use

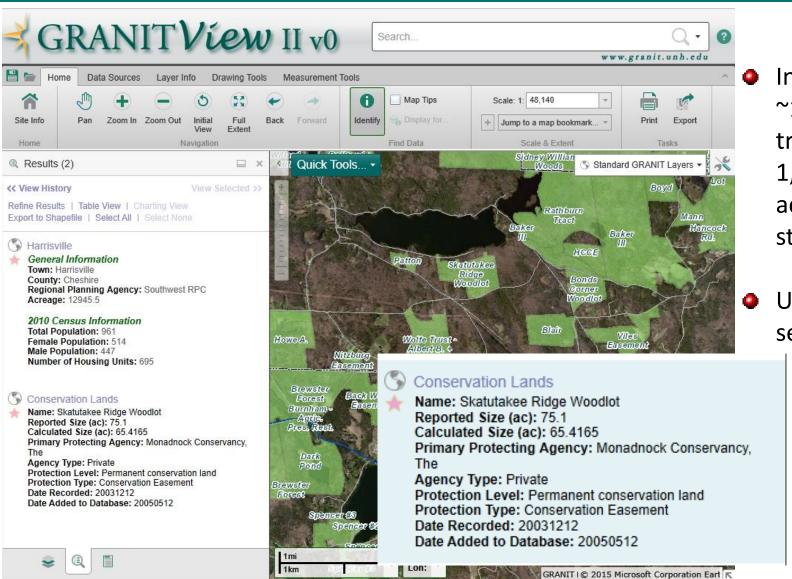




 Available for Rockingham,
 Strafford, and parts of Carroll
 Counties

Conservation Lands





Includes
~10,200
tracts of land;
1,850,000
acres
statewide

Updated semi-annually

Accessing GRANIT Data



- GRANIT Web Site
- LiDAR Data Distribution Site
- Web Services
- Online Viewers
 - GRANITViewII
 - NH Coastal Viewer
 - Historic USGS Quad Viewer

GRANIT Web Site – granit.unh.edu



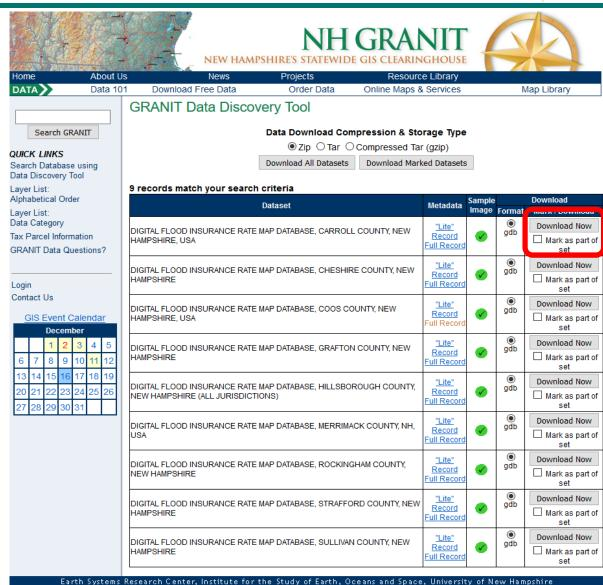


GRANIT Web Site



For local access:

- Search by keyword or data listing
- Download from website or ftp site
- Request external media



8 College Rd, Morse Hall, Durham, NH 03824 🍨 granit@unh.edu 🍨 Phone: (603)862-1792 👲 Fax: (603)862-0188

GRANIT Web Site





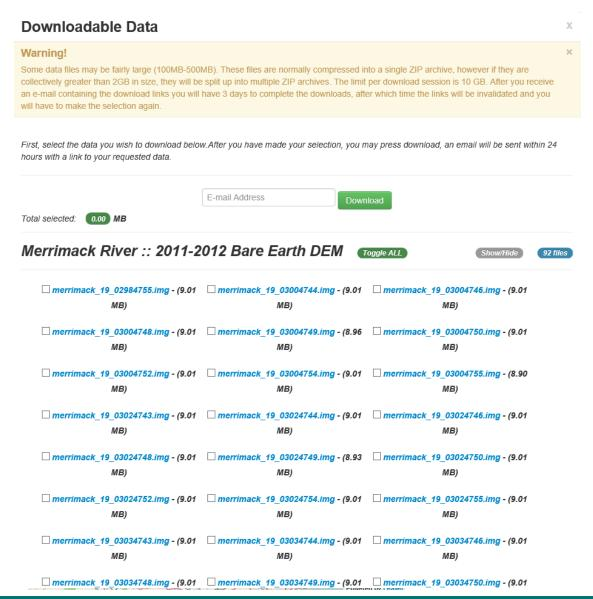


Britania di anta i di data di anta da				
Inland Water Resources				
Layer Name	More Info/ Status Map	Download from Data Discovery Tool	FTP	Request Media
Aquifers: Aquifer Boundaries	i	N/A	(CD DVD
Aquifers: Low Flow Stream Measurements	i	N/A	(CD DVD
Aquifers: Saturated Thickness	i	N/A	(1)	CD DVD
Aquifers: Seismic Lines	i	N/A	1	CD DVD
Aquifers: Transmissivity	•	N/A	1	CD DVD
Aquifers: Water Table	i	N/A	1	CD DVD
Aquifers: Wells, Borings, and Spring Sites	i	N/A	1	CD DVD
Dam Inventory	N/A	业	1	N/A
Designated Rivers 24k	N/A	业	1	CD
Digital Flood Insurance Rate Maps	i	业	1	CD DVD
Level 6 Hydrologic Unit Boundaries for New Hampshire	i	业	1	CD DVD
NH Wetlands Base Map	i	业	1	DVD
New Hampshire Hydrography Dataset	i	业		CD DVD
Wetlands: Coastal	i	N/A	1	CD DVD
Wetlands: Great Bay	i	N/A	1	CD DVD
Wetlands: National Wetlands Inventory	i	业	1	CD DVD

Aquaculture Resources N/A 🕕 🙃 🐽

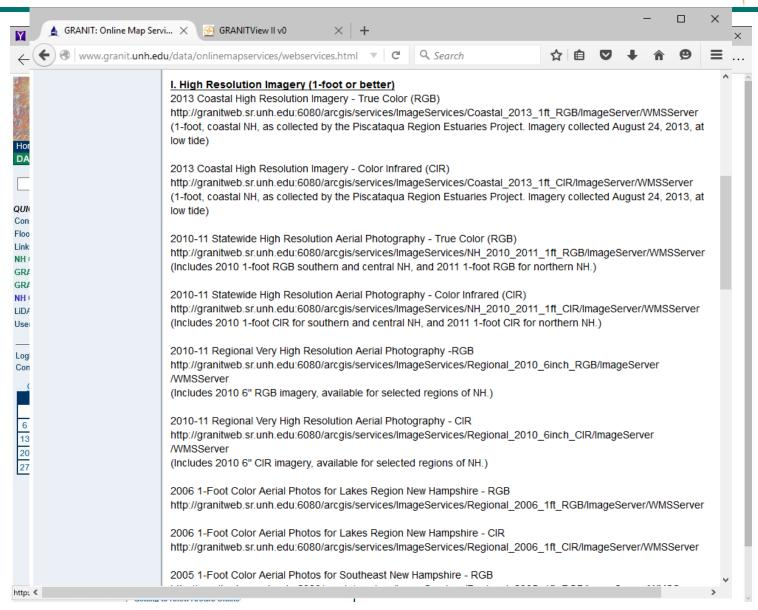
LiDAR Data Distribution Site – lidar.unh.edu





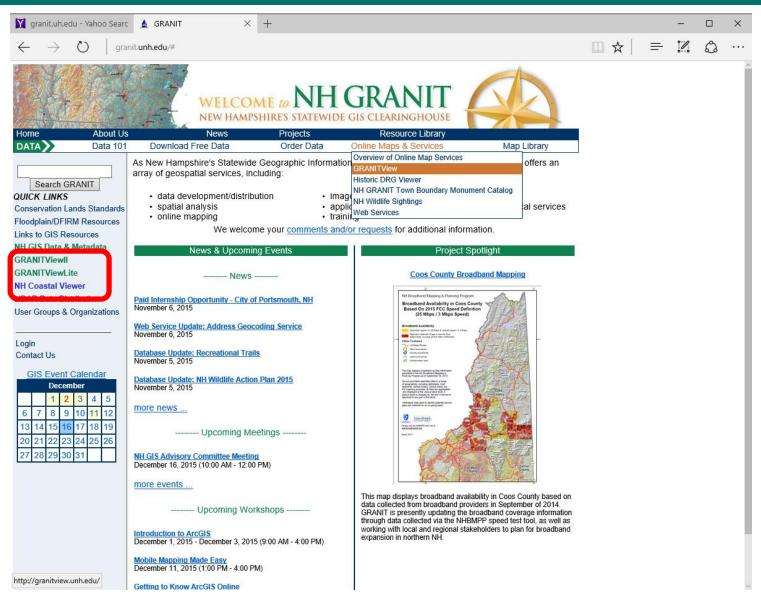
Web Services





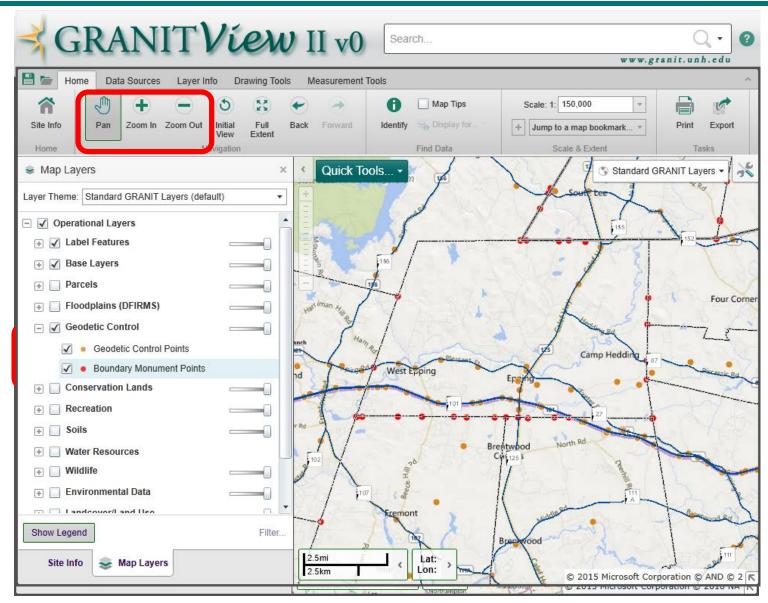
Online Viewers





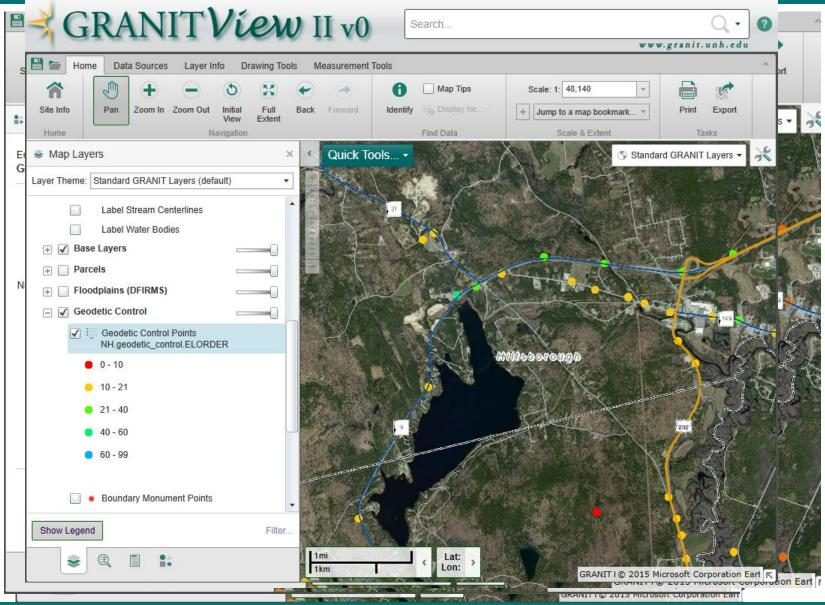
Online Viewers - GRANITViewII





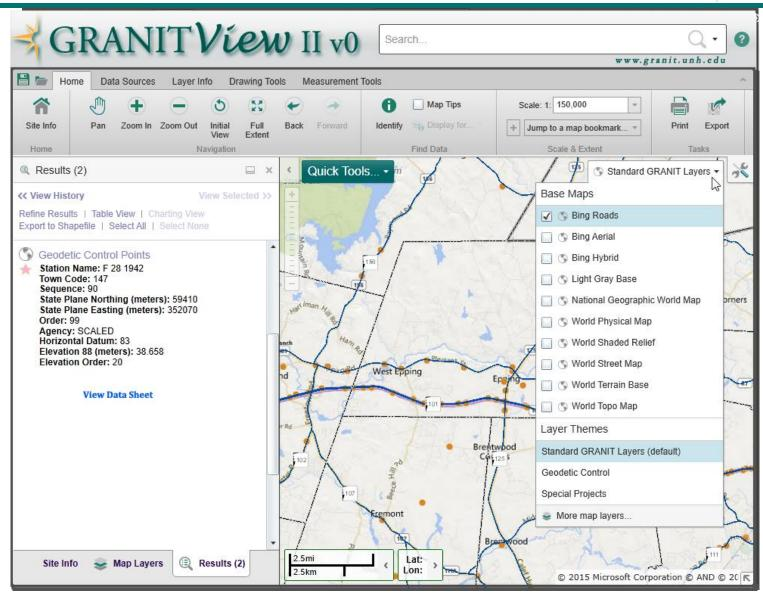
Online Viewers - GRANITViewII





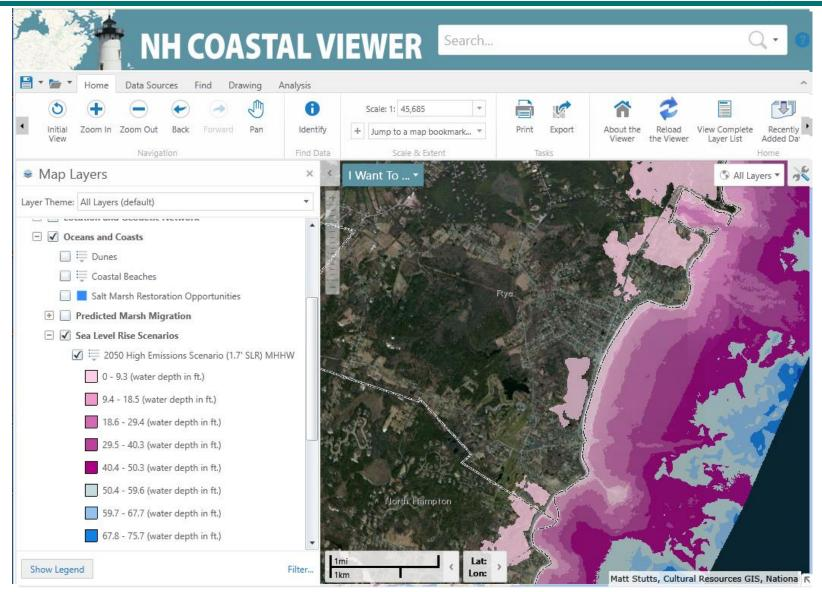
Online Viewers - GRANITViewII





Online Viewers – Coastal Viewer





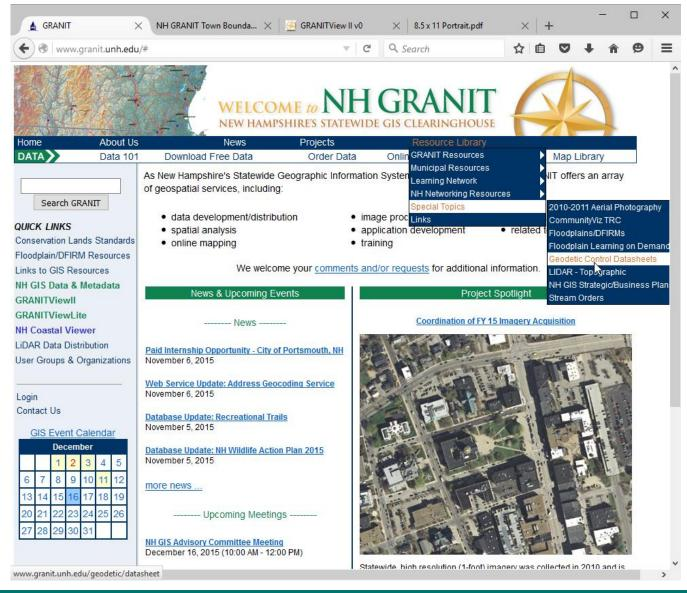
Other GRANIT Resources



- Geodetic Control Data Sheets
- Town Boundary Monument Catalog
- NH Wetlands Mapper
- NH Wildlife Sitings Site

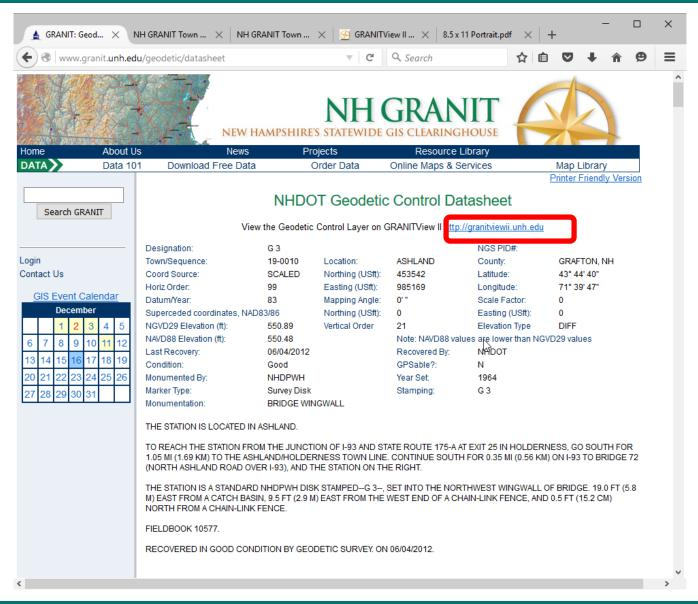
Geodetic Control Data Sheets





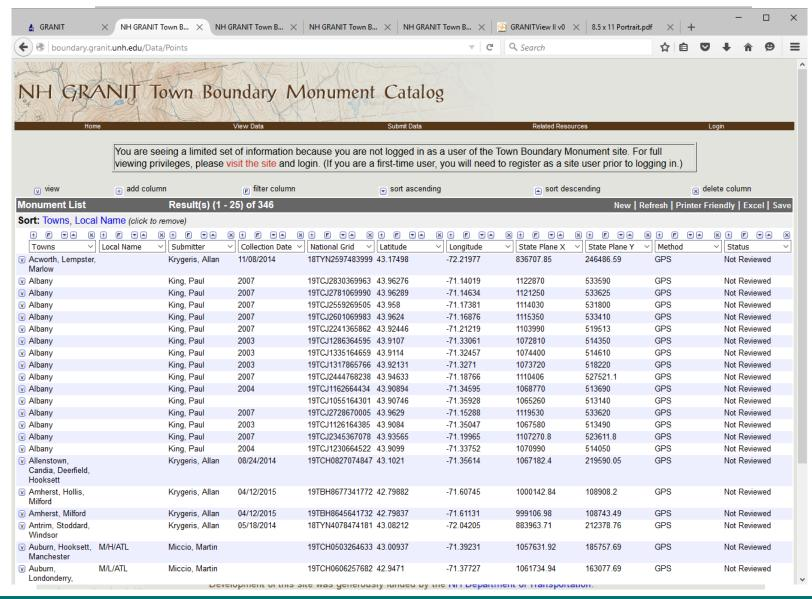
Geodetic Control Data Sheets






Town Boundary Monument Catalog





NH Wetlands Mapper





NH Wildlife Sitings Site

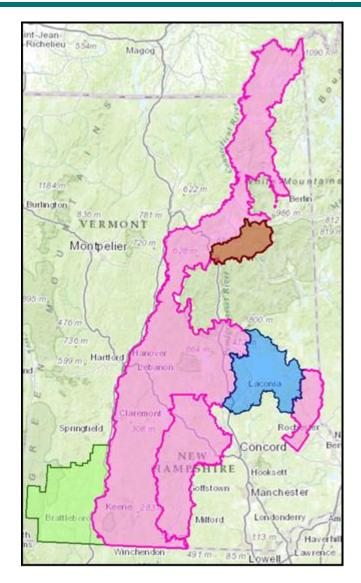




Data Updates



- 2015 Statewide Orthoimagery
 - 4-band imagery
 - Spring, 2015 acquisition, winter 2015/2016 delivery
- 2015 LiDAR
 - ~5,000 sq. miles
 - Fall 2015 acquisition, spring 2016 delivery
- NRCS Statewide Soils Update
- Floodplains Rockingham County



Questions/Discussions



- Other Data Sets of Interest?
- Other Map Services?
- Tools?

Contact Info:

Fay Rubin
Earth Systems Research Center
University of New Hampshire
fay.rubin@unh.edu

granit.unh.edu granitviewii.unh.edu